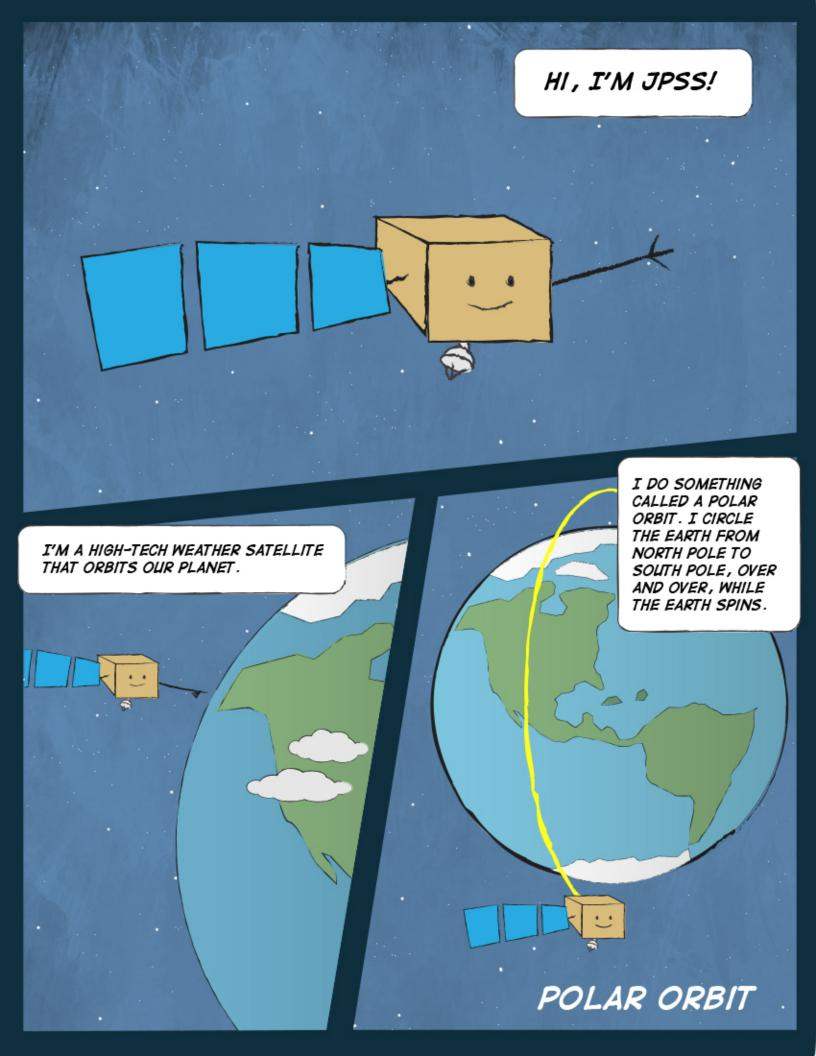


MEET

1255

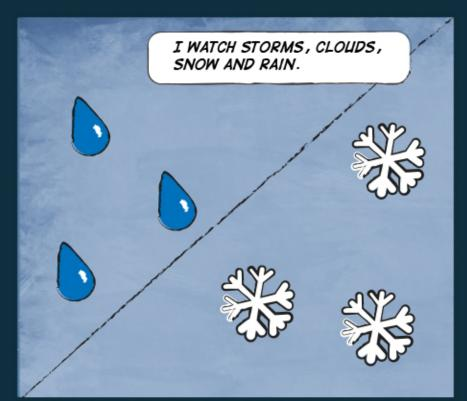
THE JOINT POLAR SATELLITE SYSTEM


 \square



WHILE I DO THAT, I GET LOTS OF INFORMATION ABOUT WHAT'S GOING ON AROUND THE GLOBE.












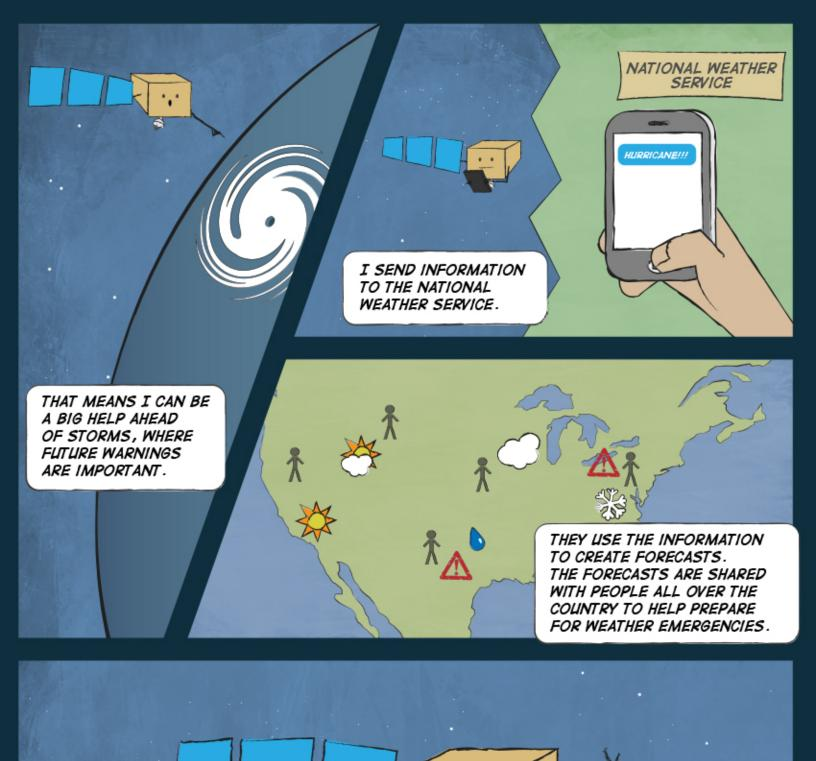


THIS INFORMATION IS USED FOR ALL KINDS OF THINGS. IT HELPS US TAKE CARE OF OUR COASTS AND ALL THE AMAZING THINGS THAT LIVE THERE.

THE INFORMATION ALSO HELPS US MONITOR HARMFUL WEATHER EVENTS—LIKE FLOODS AND DROUGHTS—AND MEASURE THE HEALTH OF THE ENVIRONMENT.







SO LOOK TO THE SKY AND WAVE. I'LL BE FLYING BY!

SEE THE VIDEO AT SCIJINKS.GOV/JPSS!

TO FIND WEATHER INFORMATION FOR STUDENTS, VISIT THE NOAA SCIJINKS WEBSITE AT SCIJINKS.GOV.

f SCIJINKS FACEBOOK: FACEBOOK.COM/SCIJINKS **b** SCIJINKS TWITTER: TWITTER.COM/SCIJINKS

FOR MORE INFORMATION ABOLT JPSS, VISIT JPSS.NOAA.GOV.

F NOAA SATELLITES FACEBOOK: FACEBOOK.COM/NOAANESDIS

- **L** NOAA SATELLITES TWITTER: TWITTER COM/NOAASATELLITES
- MOAA SATELLLITES YOUTUBE: YOUTUBE COM/USER/NOAASATELLITES
- •• NOAA SATELLITES FLICKR: FLICKR.COM/NOAASATELLITES